

## INTERNATIONAL JOURNAL OF CREATIVE RESEARCH THOUGHTS (IJCRT)

An International Open Access, Peer-reviewed, Refereed Journal

# **Pothole Detection In A Video**

M. V. Kishore<sup>1</sup>, G. Lalitha<sup>2</sup>, P. Madhu Sree<sup>3</sup>, Ch Bhavana<sup>4</sup>, S. Kalyan Ram<sup>5</sup> <sup>1</sup> Assistant Professor, Anil Neerukonda Institute of Technology and Sciences College <sup>2,3,4,5</sup> Student, Anil Neerukonda Institute of Technology and Sciences College

**Abstract--** The project "Pothole Detection in a Video" aims to address critical issue of the road maintenance and safety by leveraging computer vision techniques. Potholes pose a significant threat to both drivers and pedestrians, leading to accidents, vehicle damage, and increased road maintenance costs. The proposed system utilizes algorithms to detect automatically and locate potholes within video footage, providing a proactive solution for timely repairs and improved road safety.

The alert will be given based on type of the vehicle, it ensures that whether the potholes damages the vehicle or not and then alerts the vehicle based on that.

The project employs computer vision methods to analyze video frames, identifying the key features that are associated with potholes, such as shape, depth, and texture. Through systematic frame scanning, potential potholes are detected and their locations marked. To enhance accuracy, the system incorporates machine learning, allowing the algorithm to learn from a dataset of labeled pothole images, minimizing false positives and adapting to various road conditions.

The significance of this project lies in their potential to contribute to smart city initiatives and transportation management systems, aiding in efficient maintenance of the road infrastructure. By automating the pothole detection process, the system facilitates quick response times for repairs, ultimately improving the overall quality and safety of road networks. This project provides an opportunity for to explore the intersection of computer vision, machine learning, and real-world applications, making a tangible impact on urban infrastructure challenges.

*Keywords*—Pothole detection, Image Processing, Convolutional Neural Network(CNN), Computer Vision, Machine Learning.

#### I. INTRODUCTION

The presence of the potholes on roadways is a pervasive and persistent problem in many parts of the world. Potholes not only cause discomfort to drivers but also pose a significant risk to road safety. In this era of technological advancements, the application of the computer vision and artificial intelligence has opened up new possibilities for addressing this age-old challenge. This use of pothole detection in a video has gained traction as a promising solution. By employing cutting-edge technology, these systems aim to automatically identify and classify potholes from video footage, facilitating quicker responses to road maintenance needs and improving overall road safety. It also alerts the vehicles based on whether the potholes damages the vehicle or not.

This project focuses on development of a real-time pothole detection system for video data. The potential benefits of such a system are numerous. By swiftly identifying and assessing potholes, it can significantly reduce number of accidents and vehicle damage caused by these road hazards. Furthermore, it aids in the efficient allocation of resources for timely repairs, leading to cost savings and the overall improvement of road infrastructure.

This project endeavours to harness the power of modern technology to enhance the road safety and reduce the inconveniences caused by potholes. Through the development of the pothole detection system in a video, we aim to create safer and reliable road networks for communities, making daily commutes a smoother and more secure experience for all.

## II. RELATED WORK

Pothole Detection in Images: Early efforts in pothole detection primarily focused on analyzing images captured by static cameras or vehicles. Techniques such as edge detection, texture analysis, and machine learning-based classifiers were commonly employed [1, 2, 3, 6].

Object Detection in Videos: Object detection in videos has seen the remarkable advancements with the development of the deep learning architectures. Methods like YOLO (You Only Look Once) in dynamic mode [4], SSD (Single Shot Multibox Detector) using web-based [5], and Faster R-CNN (Region-based Convolutional Neural Network) [4] have demonstrated high accuracy and efficiency in detecting objects of interest in real-time video streams.

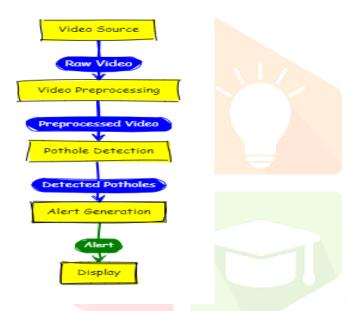
Pothole Detection in Videos: Recent research has extended object detection techniques to address the specific challenges posed by pothole detection in videos. NH M et al.[4] proposed video summarization and captioning using the dynamic mode decomposition. Their approach achieved results in detecting and localizing potholes under varying environmental conditions.

Transfer Learning for Pothole Detection: Transfer learning, particularly using pre-trained models on large-scale datasets, has shown promise in improving pothole detection performance with limited annotated data. Studies by J King Saud Univ Comput Inf Sci. ISSN. [2] demonstrated the Convolutional networks based potholes detection using the thermal imaging.

Challenges and Opportunities: Despite the progress made in the pothole detection research, several challenges remain, including robustness to varying lighting conditions, accurate localization of small and irregularly shaped potholes, and scalability to large-scale surveillance systems. Addressing these challenges presents the opportunities for future research in this domain

#### III. LITERATURE SURVEY

**Pothole Detection Techniques:** Previous research has explored the various techniques for pothole detection using computer vision. Image processing algorithms, edge detection, and the feature extraction methods have been applied to identify irregularities in road surfaces. Additionally, some studies have been investigated the use of 3D imaging technologies to capture the depth and dimensions of potholes accurately.



**Computer Vision in Transportation:** The application of computer vision in transportation systems has gained momentum. Researchers had developed systems for the vehicle detection, traffic monitoring, and road condition assessment. Pothole detection is a critical aspect of these systems, contributing to the comprehensive infrastructure management.

Machine Learning for Anomaly Detection: Machine learning algorithms, deep learning models, have shown the promise in anomaly detection tasks. Researchers have explored use of the convolutional neural networks (CNNs) and deep learning architectures for automatic identification of the potholes in images. The ability of these models to learn complex patterns and features is crucial for accurate detection.

**Dataset Creation and Labelling:** The availability of the labelled datasets is essential for training of the machine learning models. Previous studies have focused on creating datasets specifically tailored for pothole detection, including images captured under the different light conditions, weather scenarios, and road types. The challenges associated with dataset diversity and the impact on model generalization have been investigated.

**Integration with Geographic Information Systems (GIS):** Some studies have explored the integration of pothole detection systems with GIS for better spatial analysis. GIS enables the mapping of detected potholes, providing valuable information for the urban planning and targeted road maintenance. This integration enhances the overall effectiveness of pothole management systems.

**Real-Time Pothole Detection:** The importance of real-time pothole detection systems has been emphasized in the literature. Researchers have proposed the solutions that enable immediate notification of detected potholes to relevant authorities, ensuring swift action in repairing road defects and minimizing the potential risks associated with them.

**Challenges and Limitations:** Despite advancements, challenges such as robustness to varying environmental conditions, the need for extensive training data, and potential for the false positives remain. Addressing these challenges is crucial for the practical implementation of pothole detection systems on a larger scale.

**Urban Infrastructure Management and Smart Cities:** Pothole detection aligns with the broader goals of smart city initiatives and intelligent transportation systems. The literature emphasizes role of the technology in creating more sustainable, efficient, and safer urban environments, making pothole detection as a key component of this vision.

In summary, the existing literature provides a foundation for the development of pothole detection systems using computer vision and machine learning. Ongoing research focuses on addressing challenges, improving accuracy, and integrating these systems into broader urban infrastructure management frameworks. The knowledge gained from these studies informs the current project's approach to creating an effective and adaptable pothole detection system in video footage.

#### **IV. EXISTING SYSTEM**

As of the last knowledge update in January 2022, various approaches and systems had been developed for the pothole detection, each with their own set of methodologies and technologies.

The field is dynamic, and new systems may have emerged since then. Here is the general overview of existing approaches:

**Image Processing Techniques:** Many existing systems utilize image processing techniques to analyse road surface images. Edge detection algorithms, colour thresholding, and texture analysis are commonly employed to identify the anomalies that indicate the presence of potholes.

**Computer Vision Systems:** Computer vision-based systems often involve use of the cameras mounted on vehicles or along roadways to capture real-time footage. Advanced algorithms analyse these video streams to detect irregularities, classifying them as potential potholes. Some systems incorporate optical flow analysis for improved accuracy.

Machine Learning and Deep Learning Models: Recent advancements in machine learning, deep learning, have been applied to pothole detection. Convolutional Neural Networks (CNNs) and other architectures are trained on large datasets of labelled pothole images to automatically learn and identify features indicative of road defects.

**Sensor-Based Systems:** Some systems integrate various sensors, such as accelerometers or vibration sensors, to detect impact of the vehicles passing over potholes. These sensor-based approaches aim to provide real-time data on road conditions, complementing visual detection methods.

**Crowdsourcing and Mobile Apps:** Crowdsourcing platforms and mobile applications had been developed to engage the public in reporting potholes. These systems allow users to capture images of road defects using their smartphones and share the location data, creating a community-driven approach to pothole identification.

**GIS Integration:** Integrating pothole detection systems with the Geographic Information Systems (GIS) enables spatial mapping of identified road defects. This integration enhances ability to prioritize and plan road maintenance activities based on geographic patterns and severity.

**Hybrid Approaches:** Some systems combine multiple technologies, such as image processing, machine learning, and sensor data fusion, to improve overall accuracy and reliability. Hybrid approaches aim to overcome limitations of the individual methods and provide a robust solution.

**Real-Time Alert Systems:** To facilitate prompt maintenance actions, several systems incorporate real-time alert mechanisms. Authorities receive notifications as soon as a pothole is detected, enabling them to take swift action in repairing the road defect.

It's important working on a pothole detection project to review and build upon existing systems, considering the strengths and weaknesses of different approaches. Advances in technology and research may offer opportunities to enhance the accuracy, efficiency, and scalability of pothole detection systems in future.

#### V. PROPOSED SYSTEM

The proposed system for "Pothole Detection in a Video" leverages cutting-edge technologies, primarily computer vision and the machine learning, to provide an automated and accurate solution for identifying and locating potholes in video footage and alert the vehicle based on whether the pothole affects the vehicle or not. The key components, features of proposed system include:

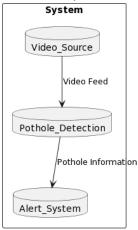
Video Input and Preprocessing, Computer Vision Algorithms, ML for Classification, Real-Time Processing and Alerts, Adaptive Learning and Updating, Integration with the Geographic Information Systems (GIS), User-Friendly Interface,

Scalability and Compatibility.

The proposed system not only addresses immediate need for the pothole detection but also aligns with broader goals of the smart city initiatives, contributing to creation of the intelligent transportation systems and enhancing overall urban infrastructure management. It provides a comprehensive and proactive approach to the road maintenance, minimizing impact of the potholes on road safety, vehicle maintenance costs.

#### VI. METHODOLOGY

The methodology for the "Pothole Detection in a Video" project can be broken down into a several modules, each contributing to the overall system.



Below is a detailed explanation of modules involved in this process:

#### 1. Data Acquisition:

**Objective:** Capture video footage of road surfaces using strategically positioned cameras.

## Implementation:

Install cameras at suitable locations to cover key areas of road networks.

Ensure continuous and high-quality video feed.

Consider factors like lighting conditions and camera angles for optimal data acquisition.

#### 2. Video Preprocessing:

**Objective:** Enhance the quality of video frames for accurate analysis.

#### Implementation:

Apply image stabilization techniques to reduce camera jitter. Implement noise reduction algorithms to improve image clarity.

Adjust for varying the light conditions using normalization techniques.

#### 3. Computer Vision Analysis:

**Objective:** Identify potential potholes by analysing distinctive features in video frames.

#### Implementation:

Utilize edge detection algorithms to highlight irregularities. Apply contour analysis to identify shapes indicative of potholes.

Incorporate pattern recognition to detect changes in road texture.

Use frame differencing for dynamic analysis of video frames. 4. Machine Learning for Classification:

**Objective:** Train models to distinguish between potholes and non-pothole features.

#### Implementation:

Curate a diverse dataset of labelled pothole images.

Train the deep neural network using the convolutional layers for feature extraction.

Implement transfer learning to leverage pre-trained models (e.g., ResNet, VGG).

Fine-tune the model on the pothole dataset for accurate classification.

### 5. Real-Time Processing and Alerts:

**Objective:** Detect potholes in real-time and trigger alerts for timely action.

#### Implementation:

Implement a real-time processing pipeline for video frames. Set a threshold for pothole detection to minimize false positives.

Integrate an alert mechanism to notify relevant authorities.

Consider use of the messaging or notification APIs for alert delivery.

#### 6. Adaptive Learning and Updating:

**Objective:** Continuously improve the system's accuracy through adaptive learning.

#### Implementation:

Implement mechanisms for user feedback on detected potholes.

Integrate the ability to update the machine learning model with the new data.

Use online learning approaches to adapt the model over time. 7. Integration with GIS:

**Objective:** Spatially map detected potholes for better management and planning.

#### Implementation:

Integrate GIS functionalities to associate geographic coordinates with pothole locations.

Create a mapping interface for visualizing pothole distribution.

Enable GIS-based queries for data analysis and decision-making.

#### 8. User-Friendly Interface:

**Objective:** Provide a user-friendly interface for system monitoring and management.

#### Implementation:

Design a web-based or desktop application for system administrators.

Include features for visualizing detected potholes, their status, and relevant information.

Implement a dashboard for real-time monitoring and reporting.

#### 9. Scalability and Compatibility:

**Objective:** Ensure that the system can be easily scaled and integrated into different environments.

#### Implementation:

Design the system architecture to accommodate additional cameras and processing power.

Develop compatibility with various video input sources and surveillance systems.


Consider modularity for the easy integration into existing infrastructure.

This modular approach will allow for a systematic development and integration of each component, facilitating collaboration among the team members with expertise in computer vision, machine learning, software development, and GIS. The iterative nature of the methodology supports ongoing improvement and adaptation to the real-world scenarios.

#### VII. RESULTS







#### VIII. CONCLUSION

The "Pothole Detection in a Video" project holds significant promise in addressing critical challenges related to road safety, infrastructure maintenance, and urban planning. The implementation of advanced computer vision, machine learning, and GIS technologies provides a robust foundation for an intelligent system capable of real-time pothole detection and spatial mapping. The comprehensive approach to monitoring road conditions, coupled with an adaptive learning mechanism, contributes to the project's potential to make a meaningful impact on city infrastructure management.

Through the iterative and adaptive development process following Agile methodologies, the project has demonstrated a commitment to responsiveness, stakeholder collaboration, and continuous improvement. The modular design of the system, encompassing video acquisition, preprocessing, computer vision analysis, machine learning classification, real-time processing, and GIS integration, reflects a wellorganized and scalable architecture.

The successful integration of the pothole detection system with GIS tools facilitates accurate spatial mapping, enabling city authorities to precisely locate and prioritize maintenance efforts. The user interface, characterized by real-time monitoring and intuitive controls, empowers system administrators with a comprehensive view of road conditions. Future developments could expand the project's capabilities, such as integrating additional sensors, optimizing for energy efficiency, and collaborating with smart city initiatives. The potential for crowdsourced data collection and predictive maintenance opens avenues for public engagement and proactive infrastructure management.

In conclusion, the "Pothole Detection in a Video" project stands as a testament to the convergence of cutting-edge technologies for the betterment of urban living. Its ability to enhance road safety, streamline maintenance processes, and contribute to broader goals of smart city initiatives positions it as a valuable asset in the realm of the intelligent transportation systems. The continuous commitment to innovation and adaptability ensures that the project remains at forefront addressing the dynamic challenges associated with urban infrastructure.

## IX. REFERENCES

 https://morth.nic.in/road-accident-in-india Aparna YB, Rachna R, Varun G, Naveen A, Aparna A (2019)
Convolutional neural networks based potholes detection using thermal imaging. J King Saud Univ Comput Inf Sci. ISSN 1319-1578.

Link : https://doi.org/10.1016/j.jksuci.2019.02.004

**3.** Alharbi A, Halikias G, Sen AAA et al (2021) A framework for dynamic smart traffic light management system. Int J Inf Tecnol

13:1769–1776.

Link : https://doi.org/10.1007/s41870-021-00755-2

**4.** Radarapu R, Gopal ASS, NH M et al (2021) Video summarization and captioning using dynamic mode decomposition

for surveillance. Int J Inf Tecnol 13:1927–1936.

Link : https://doi.org/10.1007/s41870-021-00668-0 5. Alharbi A, Halikias G, Yamin M et al (2021) Web-based framework for smart parking system. Int J Inf Tecnol13:1495–

1502. Link : https://doi.org/10.1007/s41870-021-00725-8 6. Seung-Ki R, Taehyeong K, Young-Ro K (2015) Image-based

pothole detection system for ITS service and road management system. Math Probl Eng 2015:Article ID 968361, 10 pages. Link : https://doi.org/10.1155/2015/968361

