ISSN: 2320-2882

### IJCRT.ORG



## INTERNATIONAL JOURNAL OF CREATIVE RESEARCH THOUGHTS (IJCRT)

An International Open Access, Peer-reviewed, Refereed Journal

# ROLE OF GEOSPATIAL TECHNOLOGY IN URBAN PLANNING TO ACHIEVE SUSTAINABLE DEVELOPMENT

Ms. Vrinda Prakash and Dr. Deepti Tiwari

\*Assistant Professor, Dept. of Geography, Regional Institute of Education, Ajmer \*\* Assistant Professor, Dept. of English, Regional Institute of Education, Ajmer

#### ABST<mark>RA</mark>CT

Urban planning and geospatial technology play crucial roles in achieving sustainable development and sustainable development goals by addressing the complex challenges faced by urban areas. This paper highlights the significant contributions of urban planning and geospatial technology in promoting sustainable urban development. It explores how urban planning facilitates the integration of social, economic, and environmental factors to create liveable and resilient cities. Geospatial technology, with its ability to capture, analyse, and visualize spatial data, provides decision-makers with valuable insights for informed decision-making. By leveraging accurate and up-to-date spatial data, urban planners can prioritize sustainability aspects such as land use, transportation, energy efficiency, and climate change adaptation.

This study showcases the application of geospatial technology in sustainable land use planning. Furthermore, it examines the monitoring and evaluation capabilities of geospatial technology for ongoing assessment and adjustments towards sustainable urban environments. Data have been majorly collected from secondary sources. Comprehensive review of existing literature has been conducted to gather information on the applications, benefits, and challenges of geospatial technology in urban planning for sustainable development. The findings emphasize the importance of integrating urban planning and geospatial technology as a holistic approach to achieve sustainable development, ensuring the well-being of urban residents while minimizing environmental impacts. The paper concludes by offering recommendations for policymakers, planners, and practitioners to effectively utilize urban planning and geospatial technology for the advancement of sustainable cities and communities.

Keywords: Urban Planning, Sustainable Urban Development, Geospatial Technology, Sustainable Development Goals, Land Use Planning

#### **1.1 INTRODUCTION**

This paper highlights the critical role that urban planning and geospatial technology play in achieving sustainable urban development and Sustainable Development Goals (SDGs). Geospatial technology, such as Global Positioning System (GPS) receivers and mobile devices, enables the collection of accurate and location-specific data. Urban planners can capture information about land use, infrastructure, transportation networks, and environmental features with this technology. This data forms the foundation for spatial analysis and informed decision-making. Geographic Information System (GIS) is extensively used in urban planning for data management, analysis, and visualization (Prasad. R, Sandoval. A and Sergio A, 2018). It allows planners to integrate various spatial datasets, such as land use, demographic, transportation, and environmental data, to create maps, conduct spatial analysis, and generate insights about urban platterns, trends, and relationships. Geospatial technology and urban planning are essential components for achieving sustainable development in cities.

Geospatial technology provides urban planners with accurate and up-to-date spatial data, such as land use, transportation patterns, population distribution, and environmental factors (Smith. J, Johnson. M, and Lee. D, 2020). By integrating this data into urban planning processes, decision-makers can make informed choices that consider sustainability aspects, such as reducing carbon emissions, optimizing resource allocation, and minimizing environmental impacts. Geospatial technology enables the analysis of land characteristics, including topography, soil suitability, and ecological factors (Anderson. E, Roberts. J, and Wilson. S, 2019). Planners can use this information to guide sustainable land use planning, identifying areas for urban expansion, protecting ecologically sensitive zones, and preserving green spaces. It helps balance the need for development with the conservation of natural resources and ecosystems. It allows for the analysis of transportation networks, traffic patterns, and travel demand, facilitating the development of efficient and sustainable transportation systems. By integrating public transit, cycling infrastructure, and pedestrian-friendly design, urban planners can reduce reliance on private vehicles, decrease congestion, and improve air quality.

#### 1.1.1 Urban Planning

Urban planning, also known as city planning or town planning, is a multidisciplinary field that involves designing, organizing, and guiding the development and growth of urban areas (Smith, J., 2021). It is a systematic approach to creating sustainable, functional, and equitable communities by addressing various aspects of urban life, including land use, transportation, infrastructure, housing, environment, and social and economic activities. Urban planning aims to improve the quality of life in urban areas by creating well-designed, vibrant, and liveable cities. It involves long-term visioning, policy formulation, and implementation strategies to shape the physical, social, and economic characteristics of urban spaces. The primary objectives of urban planning include land use planning, infrastructure planning, transportation planning, social equity and inclusivity, environmental sustainability etc.

Urban planning involves determining how land within a city or region should be used, considering factors such as population density, economic activities, and environmental considerations (Johnson, M., & Roberts, A. 2019). It involves zoning regulations, land development guidelines, and ensuring a balance between residential, commercial, industrial, and recreational spaces. It focuses on the development and management of infrastructure systems to support urban activities, including transportation networks, utilities (water supply, sewage, electricity), public facilities (schools, hospitals, parks), and communication systems. Urban planning emphasizes sustainable development principles by integrating environmental considerations into urban design and development. It includes promoting green spaces, managing natural resources, mitigating and adapting to climate change, and enhancing ecological resilience in urban areas.

#### 1.1.2 Geospatial Technology

Geospatial technology utilizes various hardware and software to work with spatial data and provides valuable insights into the spatial relationships, patterns, and processes that occur on the Earth's surface. Some common components of geospatial technology include:

- Geographic Information Systems (GIS): GIS is a computer-based system for capturing, storing, analysing, and presenting geographic data. It allows for the creation of maps, spatial queries, spatial analysis, and the integration of various data layers to gain insights into spatial relationships and patterns.
- Remote Sensing: Remote sensing technologies, such as satellite sensors or aerial cameras, capture data that can be used for mapping, land cover classification, monitoring environmental changes, and other spatial analyses.
- Global Navigation Satellite Systems (GNSS): GNSS, including systems like GPS (Global Positioning System), GLONASS, and Galileo, enable precise positioning and navigation using satellites. GNSS technology allows for accurate location determination, data collection, and tracking of movement.
- Geospatial Data Collection Tools: Geospatial technology utilizes various tools for data collection, such as GPS receivers, mobile devices with built-in GPS, or surveying equipment. These tools enable the collection of location-specific data, including coordinates, attributes, or field observations.
- Spatial Analysis and Modelling: Geospatial technology allows for spatial analysis and modelling to understand and predict spatial patterns and relationships. This includes analysing proximity, overlaying different data layers, conducting spatial statistics, and developing models to simulate and forecast spatial phenomena.
- Web Mapping and Visualization: Geospatial technology enables the creation of web-based mapping applications and visualization tools. These platforms facilitate the interactive exploration and dissemination of geospatial data and analysis results to a wider audience.

Geospatial technology finds applications in various fields, including urban planning, environmental management, agriculture, transportation, disaster management, natural resource management, and public health. It provides valuable insights for decision-making, resource allocation, and policy planning by integrating spatial data and analysis into diverse disciplines.

#### **1.2 OBJECTIVES OF THE STUDY**

- 1. To explore the applications of geospatial technology in urban planning to achieve sustainable development.
- 2. To explore the challenges and opportunities of embracing geospatial technology in urban planning for resilient, sustainable, and liveable urban spaces and provide recommendations for the same.

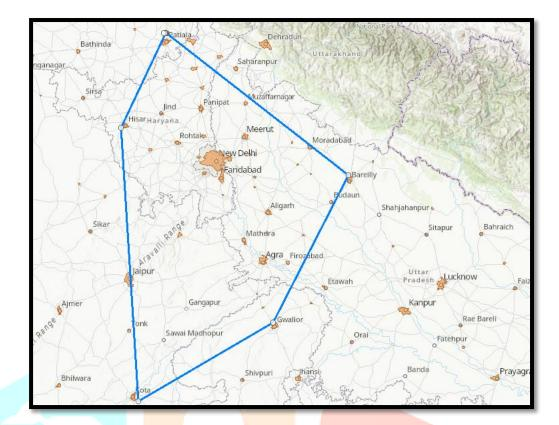
#### **1.3 METHODOLOGY**

It is a theoretical paper which revolves around the understanding of the relationship between urban planning and geospatial technology in achieving sustainable development. The methodology of the paper involves collecting data from secondary sources, primarily through a comprehensive review of existing literature. The focus is on gathering information related to the applications, benefits, and challenges of geospatial technology in urban planning for sustainable development. To understand how geospatial technology is applied in urban planning to achieve sustainable development, various geospatial data sources are utilized. These include satellite imagery, Geographic Information Systems (GIS) databases, and open data repositories. To analyse the impact of accurate and up-to-date spatial data on decision-making processes, a similar process is followed. This analysis aims to provide a theoretical foundation for the study and identify any research gaps. By employing this methodology, the paper aims to gain valuable insights into how geospatial technology can contribute to sustainable urban development. The use of secondary data and literature reviews allows for a comprehensive and systematic understanding of the subject, while the analysis of geospatial data sources provides practical examples of its application. The findings of this study can inform policymakers, planners, and practitioners on the importance of integrating geospatial technology in urban planning for achieving sustainable cities and communities. 10

#### **1.4 DISCUSSION**

Geospatial technology, with its ability to capture, analyse, and visualize spatial data, offers valuable applications in urban planning to achieve sustainable development such as land use planning, transportation and mobility planning, energy and resource efficiency, climate change adaptation and mitigation and monitoring and evaluation. By integrating this information, urban planners can guide sustainable land use planning efforts. Geospatial analysis helps identify areas for urban expansion, protect ecologically sensitive zones, and preserve green spaces (see Fig 1).

Fig 1: Shows the urban areas in the National Capital Region and selected Counter Magnet Areas

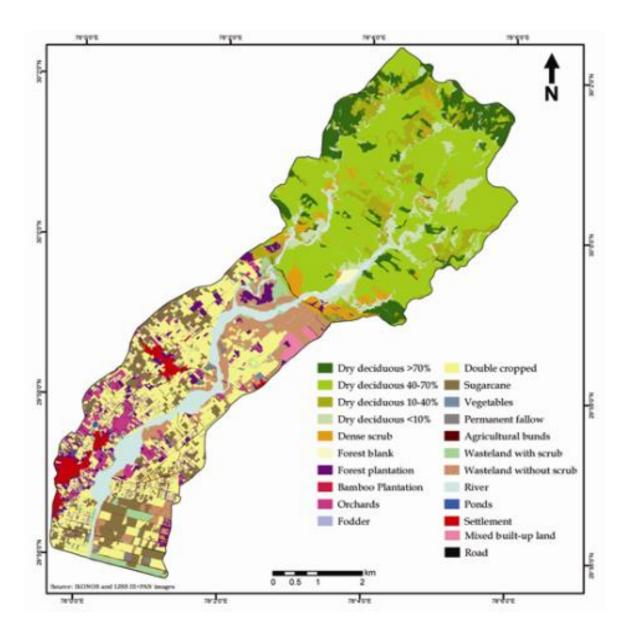


#### Source: ArcGIS online

This approach ensures a balance between development and environmental conservation, promoting sustainable land use practices. It plays a crucial role in optimizing transportation systems and promoting sustainable mobility. By analysing transportation networks, traffic patterns, and travel demand, planners can develop efficient transportation infrastructure. This technology supports the identification of areas for energy efficiency improvements and renewable energy installations. Planners can use spatial analysis to determine suitable locations for solar panels, wind turbines, or district energy systems. Geospatial analysis helps in incorporating climate risks into urban design, land use planning, and infrastructure development. Additionally, geospatial technology allows for the quantification of greenhouse gas emissions, supporting the development of mitigation plans and monitoring progress towards climate targets. (Hawchar. L, et al, 2020). Interactive mapping platforms enable residents to provide input, share feedback, and visualize proposed urban plans. By integrating data collection methods such as remote sensing, aerial imagery, and field surveys, planners can track progress and assess the effectiveness of implemented measures.

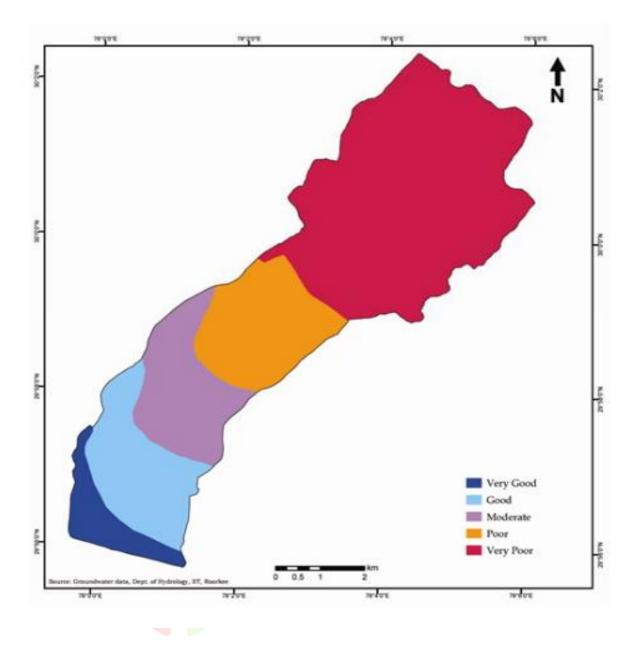
To understand the impact of accurate and up-to-date spatial data provided by geospatial technology on decisionmaking processes that prioritize sustainability, spatial data can be gathered from reliable sources such as satellite imagery, GIS databases, and geospatial data repositories. Ensure the data is accurate, up-to-date, and covers relevant aspects of urban planning and sustainability, such as land use, transportation, infrastructure, and environmental factors. Based on the findings, the study provides recommendations for decision-makers, planners, and stakeholders on how to effectively utilize accurate and up-to-date spatial data provided by geospatial technology in decision-making processes that prioritize sustainability. It also highlights best practices, strategies, and tools that can enhance the impact of spatial data on sustainability-focused decisionmaking. Fig 2 shows such example of the satellite imagery of LU/LC map of Pathri rao region in Uttarakhand. It helps in understanding the groundwater resources and crop suitability of the region for sustainable agriculture (Fig 3& 4). (Kushwaha, 2013), states that 'Sustainable development occurs only when management goals and actions are ecologically viable, economically feasible and socially desirable. The underlying concept of sustainability is that of productivity and quality of the environment, and the natural resources. This can be achieved through a set of actions that would help maintain the balance between the exploitation and regeneration/replenishment of the resources within the carrying capacity of the ecosystem'.

Fig: 2 Satellite imagery of LU/LC map of Pathri rao region in Uttarakhand



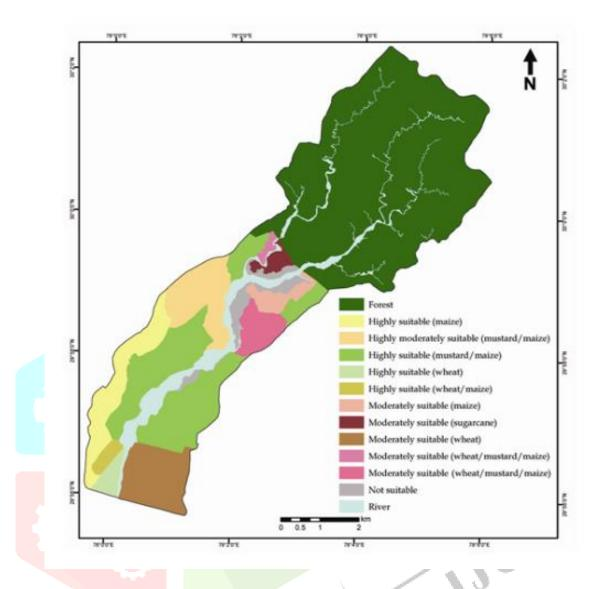
Source: Kushwaha,S.P.S, et al, (2013) Sustainable development planning in Pathri Rao sub-watreshed using geospatial techniques.

Fig 3: Shows the satellite imagery of Groundwater potential of Pathri rao region in Uttarakhand



Source: Kushwaha,S.P.S, et al, (2013) Sustainable development planning in Pathri Rao sub-watreshed using geospatial techniques.

Fig 4: Shows the satellite imagery of Crop Suitability of Pathri rao region in Uttarakhand



Source: Kushwaha, S.P.S, et al, (2013) Sustainable development planning in Pathri Rao sub-watreshed using geospatial techniques.

Embracing geospatial technology in urban planning for resilient, sustainable, and liveable urban spaces presents both challenges and opportunities. The following discussion highlights some of these challenges and opportunities. By addressing the challenges and leveraging the opportunities presented by geospatial technology in urban planning, cities can enhance their resilience, sustainability, and liveability. Effective utilization of geospatial technology can lead to more informed decision-making, integrated planning approaches, inclusive community engagement, enhanced resilience, and improved monitoring and evaluation practices

#### 1.4.1 Challenges:

 Data Quality and Availability: One of the key challenges is ensuring the availability of accurate, up-todate, and reliable geospatial data. Obtaining high-quality data can be costly and time-consuming, particularly in developing regions or areas with limited data infrastructure. Data interoperability and standardization issues may also hinder the effective integration of geospatial data from various sources.

- 2. Technological Capacity and Expertise: Implementing geospatial technology requires skilled professionals who possess knowledge in data analysis, GIS software, remote sensing, and spatial modelling. The lack of expertise and training opportunities can be a significant barrier, especially in developing regions. Building and maintaining technological capacity among planners and decision-makers is crucial for effective utilization of geospatial technology.
- 3. Integration and Collaboration: Geospatial technology should be seamlessly integrated into existing urban planning processes and workflows. This requires collaboration among multiple stakeholders, including urban planners, government agencies, researchers, and communities. Achieving effective coordination and cooperation among different entities can be challenging due to administrative and institutional barriers.
- 4. Privacy and Ethical Considerations: Geospatial technology often involves the collection and processing of sensitive data, such as personal information or location-based data. Safeguarding privacy, ensuring data security, and addressing ethical concerns related to data collection, storage, and usage are critical challenges that need to be addressed when embracing geospatial technology in urban planning.

#### **1.4.2 Opportunities:**

- Enhanced Decision-Making: Geospatial technology provides urban planners with a powerful toolset to make informed and evidence-based decisions. It enables spatial analysis, scenario modelling, and visualization, allowing planners to assess the potential impacts of various development scenarios on sustainability and resilience. It improves the efficiency and effectiveness of decision-making processes, leading to more sustainable urban outcomes.
- 2. Integrated Planning Approach: Geospatial technology facilitates the integration of diverse datasets from different domains, such as land use, transportation, environment, and social factors. This integration enables a comprehensive and holistic approach to urban planning, considering the complex interactions between various components of urban systems. Geospatial technology supports interdisciplinary collaboration, fostering a more integrated and coordinated planning process.
- 3. Community Engagement and Participation: Geospatial technology provides opportunities for meaningful community engagement and participation in urban planning processes. Interactive mapping platforms and citizen science initiatives allow residents to contribute data, voice their preferences, and actively participate in shaping their neighbourhoods. This inclusive approach fosters transparency, trust, and ownership among community members, leading to more sustainable and liveable urban spaces.
- 4. Resilience and Risk Assessment: Geospatial technology plays a crucial role in assessing and managing risks associated with natural disasters, climate change, and other hazards. It enables the identification of vulnerable areas, the mapping of evacuation routes, and the development of resilient infrastructure. Geospatial technology supports resilience planning by integrating hazard mapping, risk analysis, and emergency response systems, enhancing the ability of cities to withstand and recover from shocks and stresses.

5. Monitoring and Evaluation: Geospatial technology enables ongoing monitoring and evaluation of urban development projects and initiatives. It allows for the tracking of progress towards sustainability goals, assessing the effectiveness of implemented measures, and identifying areas for improvement. Geospatial data helps in measuring and reporting on key indicators, facilitating evidence-based policy-making and adaptive management.

#### 1.4.3 Recommendations:

Integrating geospatial technology into urban planning practices can effectively address the complexities of social, economic, and environmental factors and promote sustainable urban development. Here are some recommendations to facilitate the integration of geospatial technology:

- 1. Strengthen Technological Capacity: Invest in training programs and capacity-building initiatives to enhance the technical skills of urban planners and decision-makers in geospatial technology. This includes training in data analysis, GIS software, remote sensing, spatial modelling, and other relevant tools. Building expertise within the planning departments will enable effective utilization of geospatial technology.
- 2. Develop Spatial Data Infrastructure (SDI): Establish a robust SDI that serves as a framework for organizing, managing, and sharing geospatial data. An SDI facilitates data integration, ensures data quality and consistency, and provides a centralized repository for spatial data. It enables efficient data exchange and collaboration among different departments and agencies involved in urban planning.
- 3. Incorporate Geospatial Analysis into Planning Processes: Integrate geospatial analysis into various stages of the planning process, including data collection, analysis, visualization, and decision-making. Utilize GIS and other geospatial tools to assess and analyze spatial patterns, relationships, and trends. Apply geospatial analysis to identify suitable locations for development, preserve green spaces, and optimize infrastructure planning.
- 4. Integrate Geospatial Technology with Sustainability Indicators: Develop and implement sustainability indicators that incorporate geospatial data to monitor progress towards sustainable urban development goals. Use geospatial analysis to measure and assess indicators related to land use, transportation, energy efficiency, air quality, and other environmental and social aspects. This integrated approach provides a comprehensive understanding of urban sustainability.
- 5. Promote Policy and Regulatory Support: Develop policies and regulations that promote the integration of geospatial technology into urban planning practices. Provide incentives for the use of geospatial technology in sustainable development initiatives. Ensure that planning regulations and guidelines align with the potential of geospatial technology and support its effective implementation.
- 6. Continuously Update and Improve Technology: Keep abreast of advancements in geospatial technology and incorporate new tools and methodologies into urban planning practices. Embrace emerging technologies such as remote sensing, LiDAR, and 3D modelling to enhance data collection, analysis, and visualization. Continuously evaluate and update geospatial software and hardware to ensure efficiency and effectiveness.

#### **1.5 CONCLUSION**

In conclusion, geospatial technology plays a pivotal role in advancing sustainable urban development. By providing accurate and up-to-date spatial data, it empowers decision-makers to make informed choices that prioritize sustainability. Through sustainable land use planning, geospatial technology helps strike a balance between development and environmental conservation. Engaging communities through interactive mapping platforms fosters inclusivity and ensures that sustainable development goals align with local needs. Finally, the monitoring and evaluation capabilities of geospatial technology enable ongoing assessment and adjustments to achieve sustainable urban environments that enhance residents' well-being while minimizing environmental impacts. By embracing geospatial technology in urban planning, cities can navigate the complexities of social, economic, and environmental factors, leading to resilient, sustainable, and liveable urban spaces.

#### REFRENCES

- Anderson. E, Roberts. J, and Wilson. S, (2019) Geospatial Technology Applications in Land Analysis: A Comprehensive Review"
- Hawchar. L, (2020) A GIS-based framework for high-level climate change risk assessment of critical infrastructure, Climate Risk Management, Volume 29, ISSN 2212-0963, https://doi.org/10.1016/j.crm.2020.100235.
- Johnson, M., & Roberts, A. (2019). Land Use Planning in Urban Areas. Journal of Urban Studies, 15(3), 230-245
- Kushwaha SPS, Subramanian SK, Chennaiah GCh, Ramana Murthy J, Rao SVC, Perumal A, Behera G (1996) Interfacing remote sensing and GIS methods for sustainable rural development. Int J Remote Sens 17(15):3055–3069.
- Kushwaha SPS, Mukhopadhyay S, Hariprasad V, Kumar S (2010) Sustainable development planning in Pathri rao sub-watershed using geospatial techniques. Curr Sci 98(11):1479–1486.
- Prakash. V. (2022) Impacts of Urban Construction on Society: A Case of Elevated Road Project in Ajmer City, Nagarlok Journal' of Indian Institute of Public Administration. Vol. LIV, Issue 4, pg 72, ISSN-0027-7584.
- Prasad. R, Sandova. A, and Sergio A. (2018) Applications of Geographic Information System (GIS) in Urban Planning: A Review"
- Smith. J, Johnson. M, and Lee. D, (2020) The Role of Geospatial Technology in Urban Planning: A Review"
- Smith, J. (2021). Urban Planning: Definition, Purpose, and Approaches. Urban Planning Journal, 7(2), 45-62.
- United States Environmental Protection Agency (2014) Enhancing Sustainable Communities with Green Infrastructure.