**IJCRT.ORG** 

ISSN: 2320-2882



## INTERNATIONAL JOURNAL OF CREATIVE RESEARCH THOUGHTS (IJCRT)

An International Open Access, Peer-reviewed, Refereed Journal

# DRONE BASED SMART GARBAGE MONITORING SYSTEM USING COMPUTER VISION

Parag Achaliya, Govind Bidgar, Hrutika Bhosale, Prasad Dhole, Kajal Gholap Department of Information

Technology, SNJB's COE Chandwad, SPPU University

Abstract: In big city areas Municipal solid waste (MSW) and its management is one of major problem in all over the world. This can causes increase in diseases, which is harmful for all the peoples and animals. To address this issue, this paper represent the smart system for the detection of garbage using image processing, which uses the drone to capture images of places with garbage. To inform It send the image and location of that place to nearest garbage collection authority using Global Positioning System (GPS) and Global System for Mobile (GSM) module. Future applications of this smart garbage monitoring system which will tackle both garbage identification and collection using robotics. Hence, the future scope and relevance of this system will be discussed.

Keywords: Municipal solid waste, diseases, image processing, GPS, GSM, robotics

#### I. INTRODUCTION

Solid waste administration has been a significant worry for a long time. Urban India produces 62.0 million tons of Municipal Solid Waste (MSW) yearly at present, of this 43 million tons (70%) is collected and 11.9 million tons (20%) is treated. About 31 million tons (50%) is dumped in landfill sites. As indicated by an ongoing accord, the per capita squander age in India is expanding at a pace of 1.3% per annum in urban areas. [1] Trash created every year over the globe adds up to billions of tons today, with just about one lakh metric huge amounts of trash produced in India every day. This can cause a significant effect on the earth. With urbanization in India, the size of urban areas and the quantity of inhabitants is rising and with it is expanding the measure of urban waste created [2].

Squander the executive is one of the essential issues looked in India regardless of the instance of created or creating districts. The key issue in the waste administration is that the trash canisters at open spots gets flooded well ahead of time before the initiation of the following cleaning process. It thus prompts different risks, for example, awful scent and offensiveness to that place which may be the main driver for the spread of different ailments. Solid condition is basic to a sound and a glad network so this issue should be handled insightfully [3].

Municipal Solid Waste (MSW) removal is a major issue for the greater part of the towns in creating nations. In India dumping of MSW on low laying territory is the basic practice in a large portion of the towns. The dumping of waste in uncontrolled way makes numerous sorts of issues for the general condition. Ground water contamination is one of the genuine impacts of the MSW dumping. The evaluation of effects on ground water sources close to MSW dumps is of impressive significance in the board and removal of strong waste [4]

The amassed squander causes ecological issues, for example, the spread of vermin species and maladies, marine plastic contamination, harm to natural life environments and poisonous quality in the land/conduits. While most urban waste administration frameworks set up are intended for standard assortment of waste from fixed areas at customary interims, there are sure places (remotely found) which go unnoticed and are consequently, not cleaned. There are applications accessible on the Google Play Store which permits the client to send an alarm message to the city organization about the status of the trash compartment. Be that as it may, this procedure is tedious as it depends on human tact and activity and correspondence by means of a middle person. A superior arrangement intended for this issue is to utilize sensors for getting data about the degree of trash in holders and give ready messages to the Garbage Collector Truck about the degree of waste in a trash compartment. In any case, the issue of waste gathering in remote spots continues. In this manner, it is critical to distinguish and oversee litter gathering at remote and undesired areas with next to zero human impedance.

Through broad foundation study and information assortment, it very well may be inferred that the vast majority of the current computerized squander the board frameworks depend on IoT and equipment gadgets, for example, infrared sensor, ultrasonic sensor,

metal sensor, and so forth for location of trash and ensuing correspondence of the receptacle status. Other than this, there are squanders arranging frameworks dependent on picture preparing which recognize metal materials or other uncommon sorts of waste. Be that as it may, these become broken if there should arise an occurrence of paper and plastic items. In addition, there are not many existing falsely savvy frameworks which are independent for squander grouping. With a joined methodology comprising of the equipment gadgets, for example, an automaton, Arduino, GPS and GSM module and picture preparing programming calculations, this paper offers a superior and imaginative answer for the issue of successful waste identification and the board in wide and remote territories.

#### II. HARDWARE USED

#### 1. Microcontroller (arduino)

Arduino is a programmable controller which can be utilized for dealing with record move activities. It can "talk"(transmit or get information) through a sequential channel, so some other gadget with sequential capacities can speak with an Arduino . Contrasts the got information and the edge level set and appropriately yield is created. The LPC2131/32/34//38 microcontrollers depend on a 16/32-piece ARM7TDMI-S CPU with constant imitating what's more, inserted follow support, that join the microcontroller with 32 kB, 64 kB, 128 kB, 256 kB and 512 kB of installed rapid blaze memory.A128-bit wide memory interface and remarkable quickening agent design empower 32-piece code execution at greatest clock rate.



Figure 1: Arduino UNO Microcontroller

#### 2. GPS and GSM module

The Global Positioning System (GPS) is a satellite-based route framework made up of in any event 24 satellites. GPS works in any climate conditions, anyplace on the planet, 24 hours per day, with no membership expenses or arrangement charges. GPS satellites circle the Earth two times per day in an exact circle. Each satellite transmits an extraordinary sign and orbital parameters that permit GPS gadgets to interpret and figure the exact area of the satellite. GPS recipients utilize this data and trilateration to figure a client's definite area. Basically, the GPS recipient gauges the separation to each satellite by the measure of time it takes to get a transmitted sign. With separation estimations from a couple of more satellites, the beneficiary can decide a client's position and show it. GSM is utilized to send message to the trash stop if the Garbage Can surpasses the set limit level. With the assistance of GSM module interfaced, we can send short instant messages to the necessary city office. GSM module is given by sim utilizes the portable help supplier and send sms to the separate specialists according to modified. It works at either the 900 MHz or 1800 MHz recurrence band.



Figure 2: GPS and GSM modem

#### III. TECHNOLOGY USED

#### 1. Drone (Unmanned Aerial Vehicles)

Automatons are Unmanned Aerial Vehicles (UAV) which works without a human pilot on board. They can either be flown utilizing a ground-based remote controller worked by a human or self-governing by installed PCs. They are generally utilized in military, business, logical, rural, peacekeeping and different applications. They can explore through enormous also, remote spots which surveillance cameras in any case neglect to cover. The automaton that will be utilized right now venture is an amassed flame wheel 450 mm model furnished with first-individual view camera. The usage of the automaton will take into consideration on going transmission of video picture set to be examined by the litter discovery profound learning structure.

#### 2. Deep Learning

Ideas of Deep Learning and Computer Vision have been utilized right now accomplish the mechanized location of litter. Profound learning is a subpart of Artificial Intelligence (AI) which is worried about imitating the learning approach that people use to pick up information from information designs. As opposed to AI calculations, profound which are managed and direct, profound learning calculations are stacked in a chain of importance of expanding intricacy and reflection. The upside of profound learning is that the program constructs the list of capabilities without anyone else with no kind of human supervision and thus is commonly quicker and progressively precise. A Deep Neural Network (DNN) is a neural system with a specific degree of intricacy, they have various layers between the information and yield layers. The DNN finds the right numerical control to transform the contribution to the yield. Profound learning inside the field of Computer Vision is worried about the programmed induction of helpful data from visual information. Picture Processing should be possible utilizing Tensor Flow, a dataflow structure created by Google for elite calculation. Tensor Flow object acknowledgment calculations are utilized to group and distinguish self-assertive articles inside bigger all-encompassing pictures got from different datasets. Tensor Flow is appropriate for conveying profound learning models.

#### 3. Photo Stitching

Photo stitching is the process of combining multiple photographic images with overlapping fields of view to produce a segmented panorama or high-resolution image. Usually performed using PC programming, most ways to deal with picture sewing require almost accurate covers among pictures and indistinguishable exposures to deliver consistent results, although some sewing calculations really advantage from diversely uncovered pictures by doing high-dynamic-go imaging in areas of cover. Some computerized cameras can fasten their photographs inside.

#### 4. Python

Python is a high-level programming language which contains built-in libraries. Being a universally useful programming language, it gives incredible executions to encourage huge information and propelled estimations with libraries, for example, Tensor Flow, Scipy, Scikit-Learn, and NumPy. Tensorflow and Scikit-Learn are libraries that give different AI systems and calculations, for example, neural systems and bolster vector machines. TensorBoard is a suite of perception apparatuses that make it more obvious, troubleshoot, and streamline TensorFlow projects. NumPy is a library for applying different progressed numerical capacities with clusters and grids, both key parts of AI calculations. Scipy is the enhanced center bundle for logical schedules in Python; it is intended to work productively on NumPy exhibits, so that Numpy and Scipy work connected at the hip. To utilize PC vision, Python was additionally actualized with Scikit-Image and OpenCV. These libraries give significant picture control apparatuses PC vision procedures, for example, include extraction and picture grouping

#### 5. Cloud Storage

In straightforward terms the 'cloud' is the capacity to have a product stage or administration from a remote area that can be unreservedly gotten to and utilized anyplace by means of Internet get to. Cloud storage platform Google cloud platform, Amazon Web Services (AWS).

#### IV. EXISTING SYSTEM

### A. Garbage monitoring system using IOT

IOT based garbage monitoring framework. This process is supported by the ultrasonic sensor which is interfaced with microcontroller to check the trash level in the dustbin. It likewise includes dampness sensor to isolate out the dry and wet trash into the separate dustbin and the information of trash level will refresh on the website page. In this manner our framework targets two essential issues that is cost and time productivity in squander arranging and squander assortment.

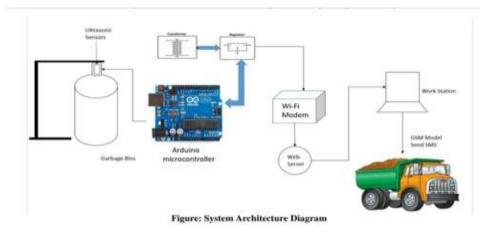


Figure 3: IOT based garbage monitoring system

IOT Based Garbage Monitoring System pays a ton towards clean and purified contamination less condition in building savvy city. This is a programmed dust canister checking framework so as to detect the full state of the trash receptacles. It gives the updates of the trash canisters to the approved clients and in this manner dispenses with the need of irregular manual checks and flooding trash receptacles.[5] This will help in keeping the earth clean. Along these lines, the trash assortment is made increasingly proficient, compelling and usable.

#### B. Android based garbage monitoring system

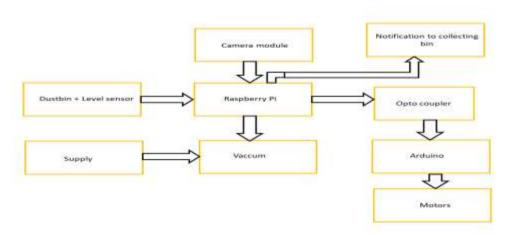
This system is novel cell phone application, which recognizes and coarsely portions trash areas in a client clicked geo-labeled picture. The application uses the proposed profound engineering of completely convolutional systems for distinguishing trash in pictures. The model has been prepared on a recently presented Garbage in Images (GINI) dataset, accomplishing a mean exactness of 87.69%. The paper likewise proposes enhancements in the system design bringing about a decrease of 87.9% in memory use and 96.8% in expectation time with no misfortune in exactness, encouraging its use in asset compelled cell phones [6].

The primary point of the cell phone application is to permit individuals to catch up on garbage they find in their neighborhood report it.

The creators utilized Bing Image Search to make their dataset and utilized the subsequent pictures to prepare their system

#### C. Garbage Detection and Collection of Garbage using computer vision

This framework is intended to such an extent that it will consequently distinguish and gather the trash and after the assortment a warning will be send to the client. The paper depicts the general perspective on the framework. In the last segment, we will talk about the future applications which will be remembered for the all-inclusive extent of the shrewd framework. The paper depicts the fundamental thought of identification and assortment. The location is finished by utilizing the picture handling calculation for example vigilant edge location. Raspberry pi camera will catch a picture of a specific region, and will store it as default picture. When an article has been recognized, the camera will catch its picture. It will recognize the article as trash, and afterward further impart the signs.



**Figure 4:** Architecture of existing system

The edge recognition calculation is utilized for the separation of the dissipated edges and smaller and collinear edges of the trash. Along these lines further assortment of the trash will be finished by utilizing vacuum module. When the camera recognizes the

trash, it will ascertain its position, adjust the engines as per the situation of the trash with the goal that it will go the obtained position and gather the trash. When the dustbin is full up to a specific breaking point, the level sensor in the canister will detect the degree of the trash and send it to the closest junk jockey truck.[7]

#### V. PROPOSED SYSTEM

This part describe about proposed system, the main motive of this project is to build system which does the garbage monitoring efficiently. The focus of this project is to build a system which takes a live video feed (or images) captured by a drone as its inputs and extracts information from the images in order to identify places contaminated with solid waste.

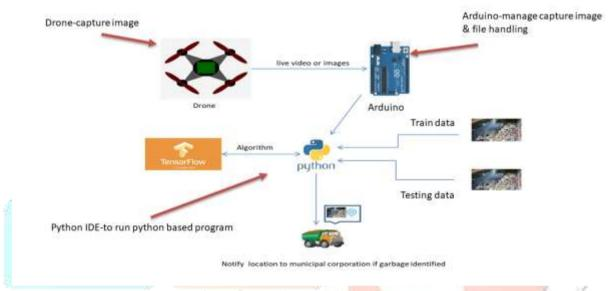


Figure 5: Architecture of proposed system

The automaton would catch a wide territory, for example, a college grounds. The automaton will be made to move the visual information recorded by it to the localserver which is a PC framework playing out the handling activities. Arduino will be utilized for taking care of record move activities which will take into account continuous recovery of caught pictures. GSM and GPS module put over the drone would send the real time location and image of corresponding area. With the help of photo stitching techniques, the live video feed will be stitched based on similar features producing panoramic images of a place. This data can then be processed using Deep-Learning image processing algorithms coded in Python.

The predefined dataset would include pictures of litter, for example, squander metal jars, bottles, folded paper, plastic packs and so on. By testing the information against the classes/classifications of the predefined dataset in Tensor Flow system, the calculation will deliver a yield which doles out a particular class to the given info picture. The ultimate objective is to send a notice which contains geographic directions (GPS based area) of the spot defiled with trash to the particular individual in-control provoking him/her to make the fundamental move. The spot organizes relating to the timestamp of the yield picture (where litter was distinguished) will be brought and resulting message will be sent.

Overall working of the proposed system is shown in Figure 5 in which drone will capture the images and with the help of arduino microcontroller it will manage the images, with the help of GSM and GPS module it will send the images and location to the in charge person. This is overall working of proposed system.

#### VII. CONCLUSION

As this framework is completely computerized, it will be productive and pertinent to all situations. The utilization of an automaton adds to successful observing of waste as it evacuates the requirement for people to physically make a trip to places for reconnaissance. This framework offers the advantages of keeping up neatness in the environment and nature. Squander aggregation in bothersome spots can be limited, even wiped out and squander the board can be improved as it were. The usage of this framework will likewise help associations in successfully overseeing waste in remote spots.

Be that as it may, regardless of its advantages, this task explicitly centers around squander checking while squander removal and wiping stay out of its degree. Along these lines, future works can be founded on building up a robotized mechanical framework to deal with the waste identified. A mechanical trash specialist can be incorporated with the automaton. The gatherer can be basically be modified to get contributions from the automaton about the sort of trash recognized whereupon the authority will tidy up the litter, isolate the loss into recyclable and non-recyclable materials. Removal of this waste will likewise be cared for by the mechanical trash specialist.

Such a coordinated framework would finish the whole procedure of waste location and assortment without any assistance without requiring human obstruction.

#### VI. REFERENCES

- [1] Anjali Pradipbhai Anadkat, B V Monisha, Manasa Puthineedi, Ankit Kumar Patnaik, Dr. Shekhar R, Riyaz Syed, "Drone based Solid Waste Detection using Deep Learning & Image Processing," Alliance International Conference on Artificial Intelligence and Machine Learning (AICAAM), April 2019.
- [2] Joshi, Rajkumar, and Sirajuddin Ahmed. "Status and challenges of municipal solid waste management in India: A review." Cogent Environmental Science 2.1 (2016): 1139434.
- [3] Kumar, N. S., Vuayalakshmi, B., Prarthana, R. J., & Shankar, A. (2016, November). IOT based smart garbage alert system using Arduino UNO. In 2016 IEEE Region 10 Conference (TENCON) (pp. 1028-1034). IEEE.
- [4] Agrawal Anita, Rama Pandey, and M. L. Agrawal. "Water quality surrounding to MSW dumps of Raipur city-A case study." Recent Research in Science and Technology 5, no. 5 (2013).
- [5] S. M. Chaware, S. Dighe, A. Joshi, N. Bajare, and R. Korke," Smart garbage monitoring system using internet of things(iot)" Ijireeice vol.5,no.1, pp.74-77,2017.
- [6] Mittal G, Yagnik KB, Garg M, Krishnan NC. Spotgarbage: smartphone app to detect garbage using deep learning. In Proceedings of the 2016 ACM International Joint Conference on Pervasive and Ubiquitous Computing 2016 Sep 12 (pp. 940-945)..
- [7] Samruddhi There, Chetan Shinde, Ashish Kumar Nath, Shubhangi A Joshi, "GARBAGE DETECTION AND COLLECTION OF GARBAGE USING COMPUTER VISION", IJIERT - International Journal of Innovations in Engineering Research and Technology, TECHNO-2K17, ISSN: 2394-3696, Page No. 8-10

