Iot Based SmartIrrigation System

¹(N. Lokesh Kumar) ²(P. Kasthuraia)

¹PG student, ²Assistant professor ^{1&2}Department of ECE

^{1&2}KMM Institute of Technology & Sciences, Tirupathi, Andhra Pradesh, India

ABSTRACT:

India is an agriculture based nation. It is important to enhance the profitability and nature of agro based items. The proposed configuration is a programmed framework that guides the client in water system process. It keeps notifying the farmer over an on-board LCD unmasks and messages particularly sent to the User PC. This proposed diamond in the rough is besides prosperous for the Users who are eye to eye power lack issues to uphold a comparable mineral deposit supply guerdon to power flaw or weak and non-uniform water supply. The casual irrigation system also keeps the Users to prepare with en masse the blackout activities on a GPRS Module. This paper proposes an automated irrigation system which monitors and maintains the desired soil moisture. This value enables the system to use appropriate quantity of water which avoids over/under irrigation. IOT is used to keep the farmers update the status of sprinklers .Based on weather conditions and the information sensor of the sprinklers will be ON/OFF. This system can be a revolvingfor our society. The device is easily reasonable by the Users of the country. This proposed design is helpful for decreasing the human effort. This is a small budget system with an essential social application.

IndexTerms: Arduino, IoT, GPRS, soil moisture sensor, DHT11

1.1 INTRODUCTION:

Agribusiness makes use of eighty five% of to be had freshwater resources around the world, and this percent will continue being overpowering in water permit as a result of people increase and copied food ask. There is a pressing need to influence frameworks to build completely concerning advancement and development for viable usage of water, exhaustive of specific, agronomic, managerial, and institutional updates. There are various structures to get water venture finances in varying plants, from focal ones to extra mechanically pushed ones.

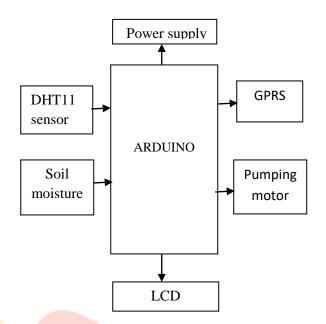
EXISTING SYSTEM:

In the Existing System, people used to check and verify the moisture content in the fields manually. This is very difficult and risk process to check the condition in the mid-night.

2.1 PROPOSED SYSTEM:

In the Proposed System the user has sufficiently used the technology in the agricultural sector, here in this system we are using the Moisture Sensor to identify the moisture content in soil and DHT11 sensor to monitor the Humidity and Temperature levels at the Fields. The Data of these Sensors is directly uploaded into the Cloud Server through GPRS and also displayed on the LCD, with this user can easily can have the Climatic, Moisture Conditions at the Fields.

Block diagram:



HARDWARE REQUIREMENTS:

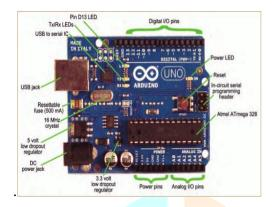
ARDUINO:

The Arduino is a best simple to use and introduced on an unmarried chip. It is an on chip programmable device this suggests the user haven't any need to use the discard the IC, we can instantly join the Arduino to the PC and picking the best communication port. The Arduino has many types NANO UNO,UNO R3 MEGA and various others; here we use Arduino UNO board. The UNO board will show up thusly.

ARDUINO UNO

Arduino UNO is ATMEGA38 controller. It has 14 digital, 6 analog pins, a 16MHz

crystal oscillator frequency, a USB connector, a power adapter, an ICSP header, and a reset get.



Arduino Board:


The Arduino board has I/O pins. It contains total 14 pins from 0 to 13 that can be used as input from Switches.

Features of Arduino (atmega38p) Microcontroller:

- Most executable instruction is single clock cycle
- At 20 MHz it has this throughput up to 20 Million Instructions Per Second (MIPS)
- ➢ It will get reset when power on.
- It also has this internal Oscillator
- For transmission and reception here in this Arduino Board has pins (0,1) as RX and TX these internally connected to this TTL serial Chip.

Soil Moisture sensor:

Soil dampness sensors degree the volumetric water content in soil. Since the direct gravimetric estimation of free soil clamminess gets for wiping out, drying, and weighting of a case, soil suddenness sensors degree the volumetric water content material roundabout by utilizing some different resources of the dirt, comprising of electric resistance. dielectric relentless. or transaction with neutrons, anintermediary for the dampness content material



Liquid Crystal Display (LCD)

LCD (Liquid Crystal display) display screen is a 16x2 liquid crystal display to show relatively simple module and is normally used as a bit of numerous devices and circuits.

There are numerous forms of LCD like 16x2 and 20x4. Here on this mission we use 16x2 liquid crystal display. Here we use dot matrix liquid crystal display.

POWER SUPPLY:

Power is used to convert AC(alternating current) to DC(Direct Current).in detail explanation of each and every component is below.

Transformers

A **transformer** is an electromagnetic device that transfers electrical energy between two or more circuits through electromagnetic induction.

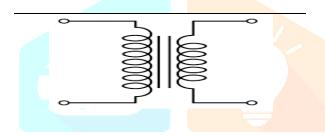


Figure: transformer symbol.



Rectifier:

Rectifier is convert AC voltage to pulsating DC voltage. There are two types of rectifiers.1.half wave rectifier and full wave rectifier.



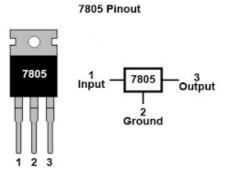
Capacitors:

Capacitor is an electronic component that stores an electric charge and releases. Capacitors are used as filters.



Voltage regulators:

A voltage regulator is an electrical regulator designed to automatically maintain a constant voltage level. The 78xx (also sometimes known as LM78xx). XX series indicates voltage like 5v and 12v.



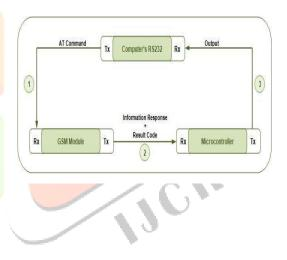
DHT11SENSOR:

This DHT11 Temperature and Humidity Sensor include an adjusted advanced flag yield with the temperature and



mugginess sensor complex. Its innovation guarantees the high dependability and magnificent long haul solidness. (2G) computerized cell systems utilized by cell phones.

A GSM/GPRS module has a MAX-232 interface for serial response with an outside World. For this circumstance, the transmitter (Tx) of the PC's Serial port is connected with the Receiver (Rx) of the GSM module's MAX-232 interface. The transmitter (Tx) of the MAX-232 of GSM/GPRS module is related with Receiver (Rx) of microcontroller's serial transmission stick.



GSM module is interfaced with Arduino Processor by adjusting the TX, RX and ground pins in it.

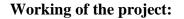
GSM/GPRS:

It is a standard set created by the ETSI to portray conventions for second era

SOFTWARE DESCRIPTION:

Arduino IDE:

The Arduino IDE programming is an open source programming, where we can have the case codes for the apprentices.In the Present world there is lot of version in the Arduino IDE in which present usage is Version 1.8.5. It is very easy to connect the PC with Arduino Board.



By utilizing DHT11 we can discover the temperature and dampness and soil dampness sensor is utilized to identify the state of the dirt. On the off chance that dirt dampness sensor is in dry condition the drawing engine will on. Here LCD is utilized to show the temperature and dampness esteems. By utilizing GPRS we can transmit the information.

PROJECT RESULTS

Project kit results:




Fig:6.1 Experimental setup with power supply



Fig6.2:Circuit operations

In this fig6.1 the circuit having power supply, arduino , moisture sensor, humidity and temperature sensor.once the circuit is ON then detect the humidity ,temperature,moisture of the soil by using sensor and display on the LCD,Then the data is send to the server. If the soil moisture is dry then the motor is in ON condition and the soil moisture is in wet then the motor is OFF. These conditions shown in figure 6.2.




Fig6.3: data seen in graph

In fig 6.3, the data is send to server is shownin figure . thetemperatue and humidity and soil moisture readings in shown in figure by using graph.

Advantages & Applications

Advantages:

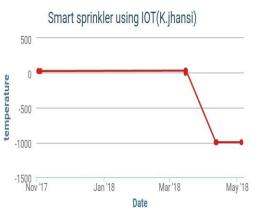
- Affords a strong, gorgeous landscape
- Wastage of water reduced
- ➤ Save money
- Provides suitability

Applications:

- \succ At home
- Nurseries, Garden

Conclusion:

The little scale water framework gadget done breeze up evidently made plans to be sensible and gotten able for improving water significant resource for provincial creation. This water framework system lets being developed in territories with water deficiency thusly enhancing practicality.



The scaled down scale water framework structure made shows that the use of water may be decreased for a given amount of fresh biomass age. The norm of sun control on this water framework device is related and clearly basic for representative plants and other humanizing stock which can be geographically isolated, in which the enthusiasm for electric imperativeness supply could be excessive. The water framework machine may be changed as per a spread of specific item hungers for and requires slightest upkeep. The specific setup of the littler scale water framework machine lets in it to be scaled up for greater nurseries or open fields. Moreover, one of a kind undertakings which join temperature seeing in compost gathering may be easily done.

References:

[1] "W. A. Jury and H. J. Vaux, —The developing worldwide water emergency: Managing shortage and struggle between water users, Adv. Agronomy, vol. 95, pp. 1–76, Sep. 2007."

[2] "X. Wang, W. Yang, A. Wheaton, N. Cooley, and B. Moran, —Efficient enlistment of optical and IR pictures for

programmed plant water push appraisal, "Computer. Electron. Agriculture. vol. 74, no. 2, pp. 230–237, Nov. 2010."

[3] "G. Yuan, Y. Lou, X. Sun, and D. Tang, —Evaluation of a crop water brought pressure to bear record for recognizing water dread in winter blanket in the North China Plain, Agriculture. Water Manage. vol. 64, no. 1, pp. 29–40, Jan. 2004."

[4] "S. B. Idso, R. D. Jackson, P. J. Pinter,
Jr., R. J. Regina to, and J. L. Hatfield,
—Normalizing the anxiety degree day
parameter for natural variability,
Agriculture. Meteorol., vol. 24, pp. 45–55,
Jan. 1981."

[5] "Y.Erdem, L.Arin, T.Erdem, S.Polat, M.Deveci, H.Okursoy, and H. T. Gültas, —Crop water overplay file for surveying water position planning of drain inundated broccoli (Brassica oleracea L. var. italica), IAgriculture. Water Manage., vol. 98, no. 1, pp. 148–156, Dec. 2010."